FORT COLLINS INTERAGENCY DISPATCH CENTER 2015 ANNUAL REPORT



The unseasonably dry and warm winter of 2015 in Northern Colorado finally gave way to a wet period that began in April and continued through May. This moisture provided much needed relief as the indices looked to be a concern towards the end of March, but by Mid-April it was clear that conditions had significantly moderated across the zone.

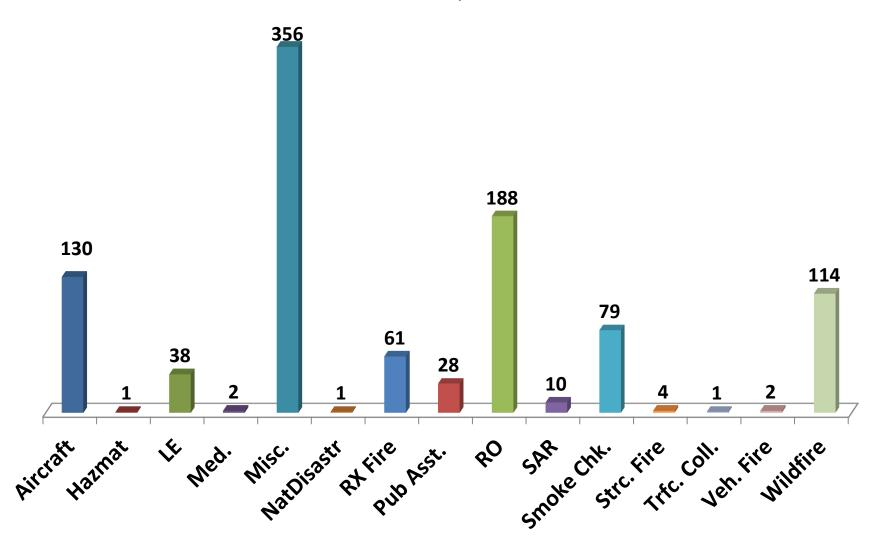
The first recorded fire in the zone was on the 18th of Jan. and by April 1st; we had 13 fires for over 500 acres across the FTC zone. The first lightning caused fire was on the West Zone of the Arapaho-Roosevelt NF, discovered on May 4; it was extinguished at .1 ac. The last fire reported for the year was on Oct. 20th, a human caused fire that was also on the West Zone of the Forest and was also extinguished at .1 ac.

Five fires in the Fort Collins Zone reached large fire reporting criteria all of which were in grass fuels; however no Interagency Incident Management teams were mobilized for in zone incidents. Nationally the Fire Preparedness Level reached 5 (highest possible) by early August and Fort Collins Dispatch was very busy supporting other geographic areas in need of resources.

With the retirement of the Forest FMO and Center Manager this past summer, FTC is looking forward to the coming year under new leadership.

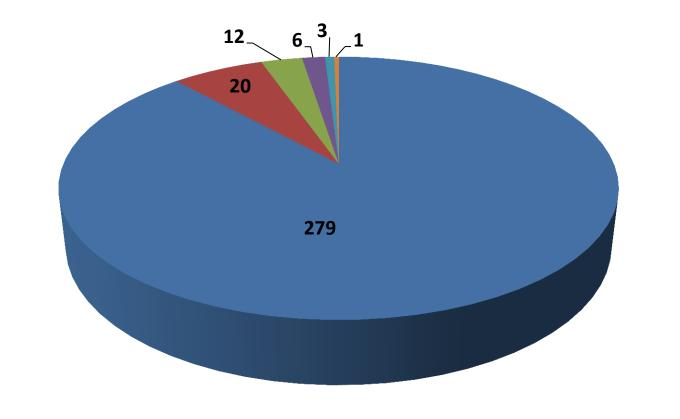
of All Incidents by Type

Total 1,015



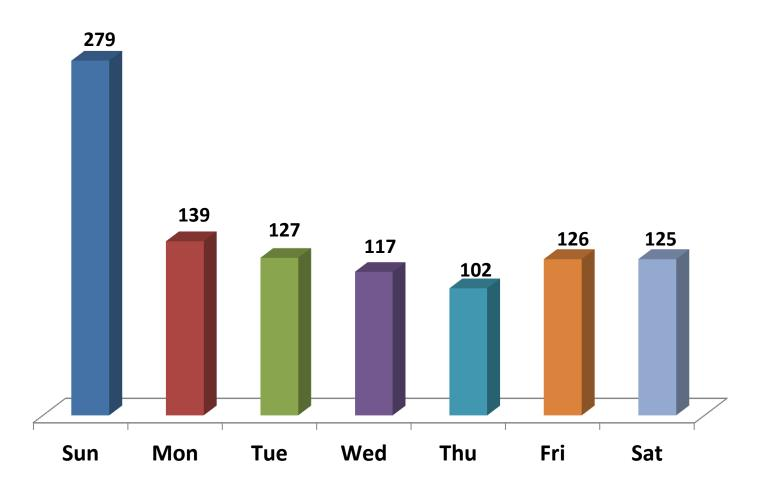
Breakdown of Miscellaneous Incidents

Total 321

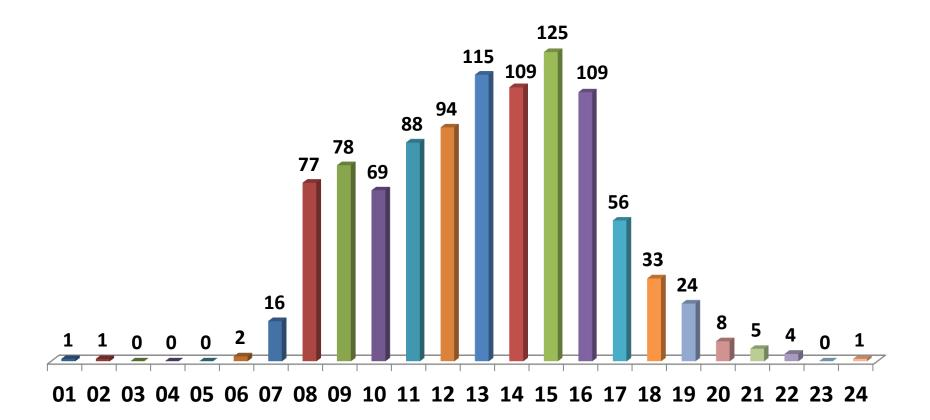


■ Campfire ■ Red Flag ■ Wx Warnings ■ Training ■ Radio Prob. ■ Comp.

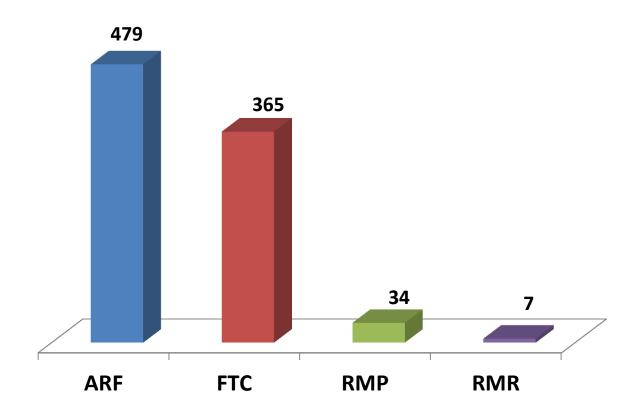
of All Incidents by Day of Week



Total # of Incidents by Time of Day



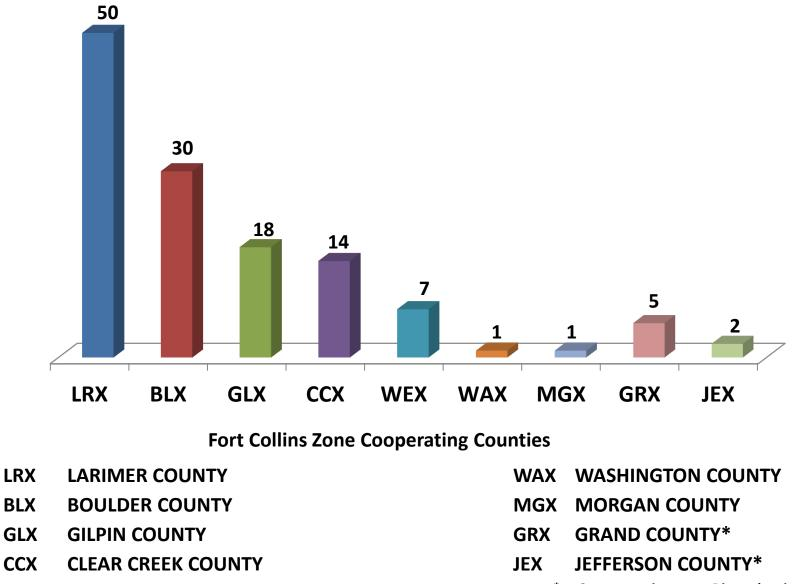
Total # of Incidents by Fed. Agency



Fort Collins Zone Cooperating Federal Agencies

ARF	ARAPAHO-ROOSEVELT NF & PAWNEE NG (USFS)	RMP	ROCKY MOUNTAIN NP (NPS)
FTC	FORT COLLINS INTERAGENCY DISPATCH CENTER	RMR	ROCKY MOUNTAIN ARSENAL (FWS)

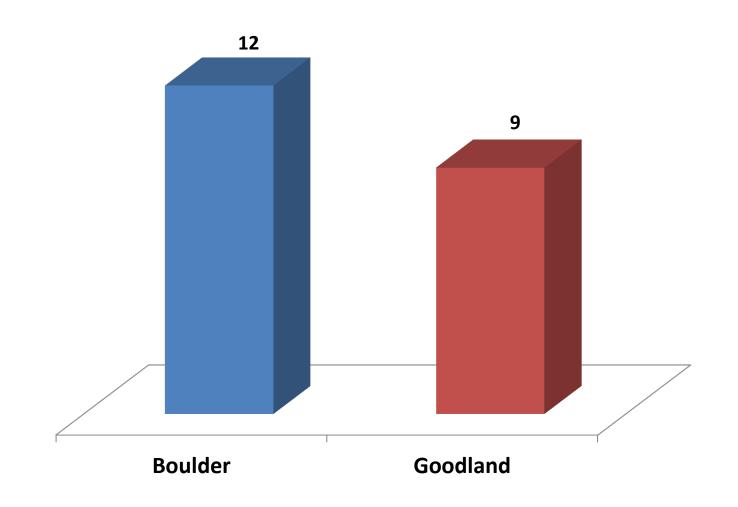
Total # of Incidents by County



WEX WELD COUNTY

* Coop. counties to our Dispatch neighbors

Red Flag Warnings by NWS Office



2015 FTC Zone Fire Totals

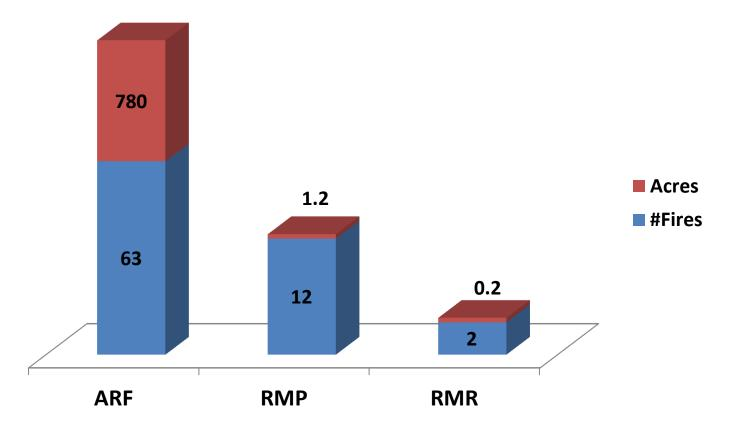
110 FIRES 13,866 ACRES

FTC ZONE		FIRES	ACRES
	2014	81	2,257
PREVIOUS 5 YRS	2013	84	2,520
2010-2014	2012	128	160,767
	2011	122	4,799
	2010	117	13,521
	5 YR. AVG.	106	36,773

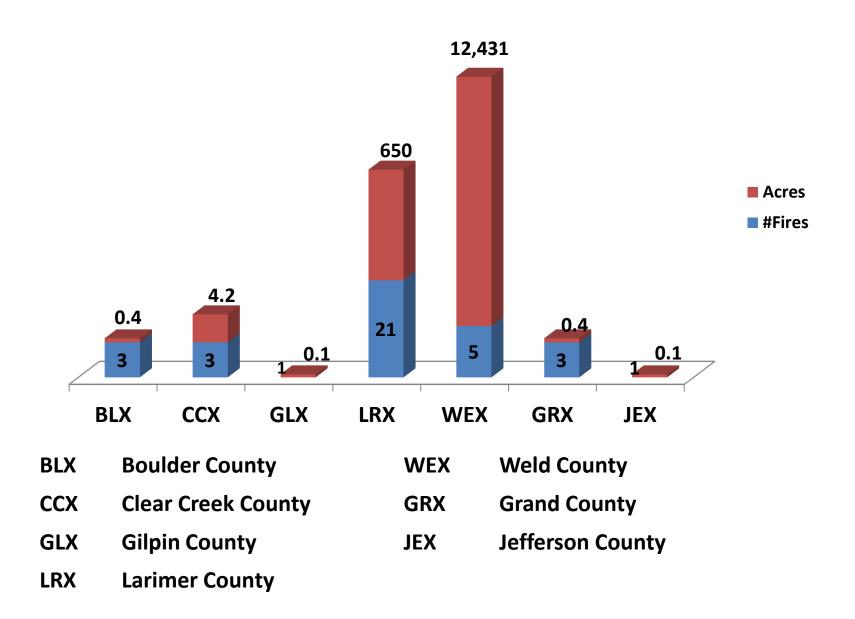
+

AGENCY/STATE (REGION)	HU	MAN	LIGHT	NING	тс	TAL
	FIRES	ACRES	FIRES	ACRES	FIRES	ACRES
F5 (R2)	56	774.86	7	4.72	63	779.58
NPS (IMR)	11	1.1	1	0.1	12	1.2
FW5 (R6)	2	0.2	0	0	2	0.2
BLM/CO	0	0	0	0	0	0
COUNTY/CO	2	0.3	1	0.1	3	0.4
COUNTY/CO	18	646.15	3	3.83	21	649.98
COUNTY/CO	3	4.2	0	0	3	4.2
COUNTY/CO	1	0.1	0	0	1	0.1
COUNTY/CO	5	12,430.60	0	0	5	12,430.60
TOTAL	98	13,857.51	12	8.75	110	13,866.26
	(REGION) F5 (R2) NP5 (IMR) FW5 (R6) BLM/CO COUNTY/CO COUNTY/CO COUNTY/CO COUNTY/CO COUNTY/CO	(REGION) FIRES F5 (R2) 56 NP5 (IMR) 11 FW5 (R6) 2 BLM/CO 0 COUNTY/CO 2 COUNTY/CO 18 COUNTY/CO 3 COUNTY/CO 1 COUNTY/CO 5	(REGION) FIRES ACRES F5 (R2) 56 774.86 NP5 (IMR) 11 1.1 FW5 (R6) 2 0.2 BLM/CO 0 0 COUNTY/CO 2 0.3 COUNTY/CO 18 646.15 COUNTY/CO 3 4.2 COUNTY/CO 1 0.1 COUNTY/CO 5 12,430.60	(REGION) FIRES ACRES FIRES F5 (R2) 56 774.86 7 NP5 (IMR) 11 1.1 1 FW5 (R6) 2 0.2 0 BLM/CO 0 0 0 COUNTY/CO 2 0.3 1 COUNTY/CO 18 646.15 3 COUNTY/CO 3 4.2 0 COUNTY/CO 1 0.1 0	(REGION) FIRES ACRES FIRES ACRES F5 (R2) 56 774.86 7 4.72 NP5 (IMR) 11 1.1 1 0.1 FW5 (R6) 2 0.2 0 0 BLM/CO 0 0 0 0 COUNTY/CO 2 0.3 1 0.1 COUNTY/CO 18 646.15 3 3.83 COUNTY/CO 1 0.1 0 0 COUNTY/CO 5 12,430.60 0 0	(REGION) FIRES ACRES FIRES ACRES FIRES ACRES FIRES F5 (R2) 56 774.86 7 4.72 63 NP5 (IMR) 11 1.1 1 0.1 12 FW5 (R6) 2 0.2 0 0 2 BLM/CO 0 0 0 0 0 COUNTY/CO 2 0.3 1 0.1 3 COUNTY/CO 18 646.15 3 3.83 21 COUNTY/CO 1 0.1 0 1 1 COUNTY/CO 5 12,430.60 0 0 5

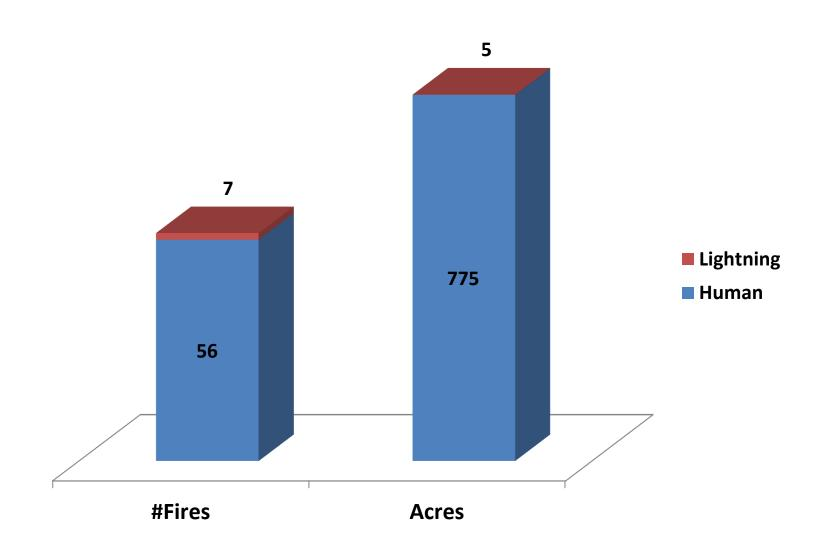
Fires / Acres by Agency



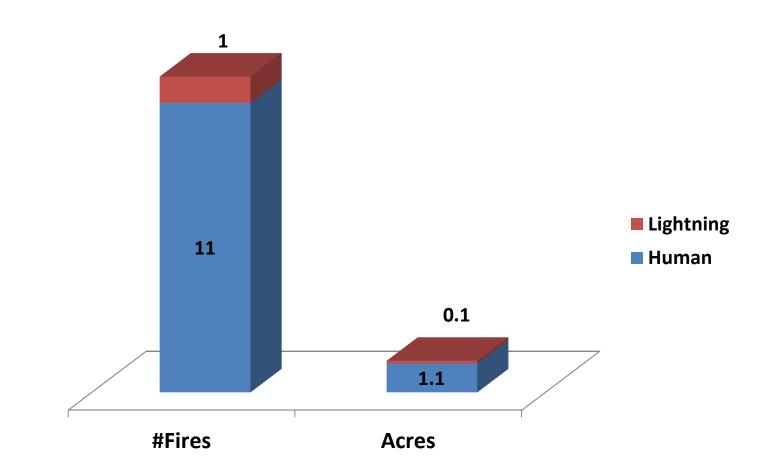
Fires / Acres by County



ARF Fires / Acres by Cause

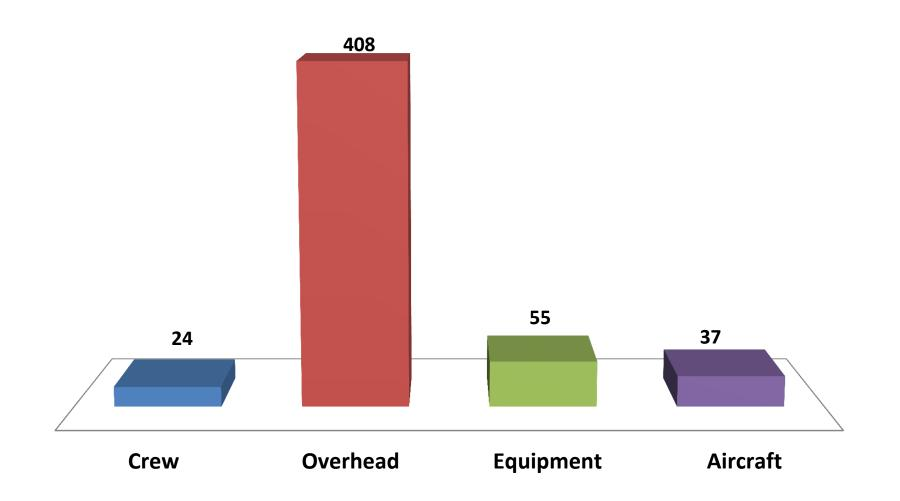


RMP Fires / Acres by Cause

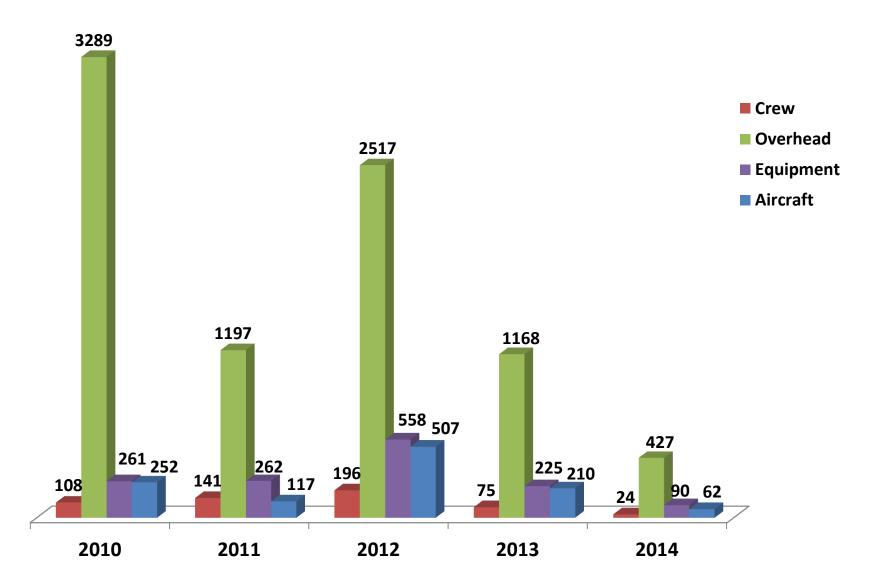


RESOURCE ORDERS 2015

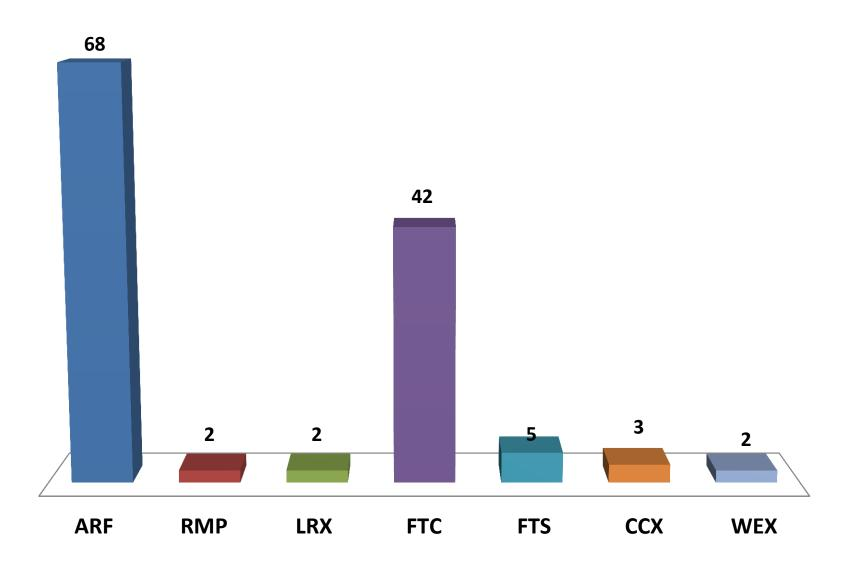
Total # of Requests by Catalog



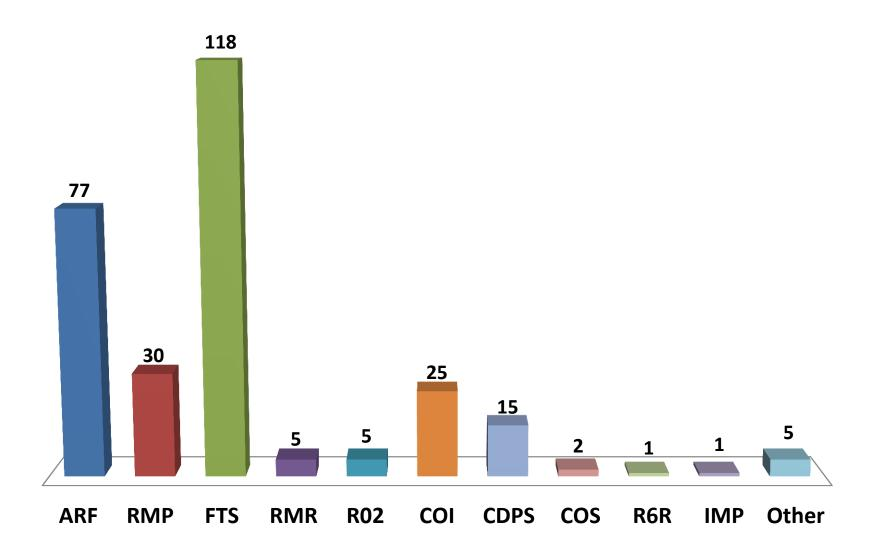
5 Year Request Average Crews-109, Overhead-1,720, Equipment- 279, Aircraft- 230



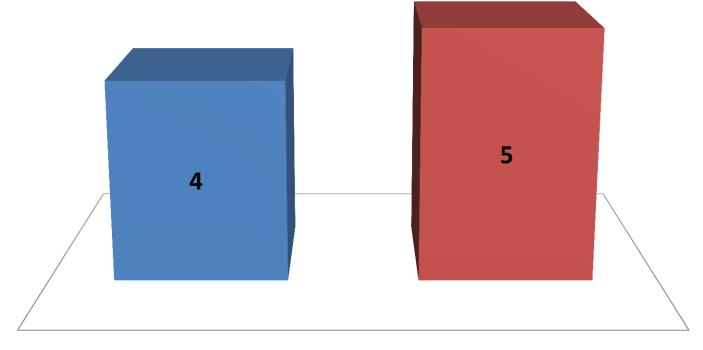
Overhead Requests in Zone by Agency



Overhead Requests Out of Zone by Agency



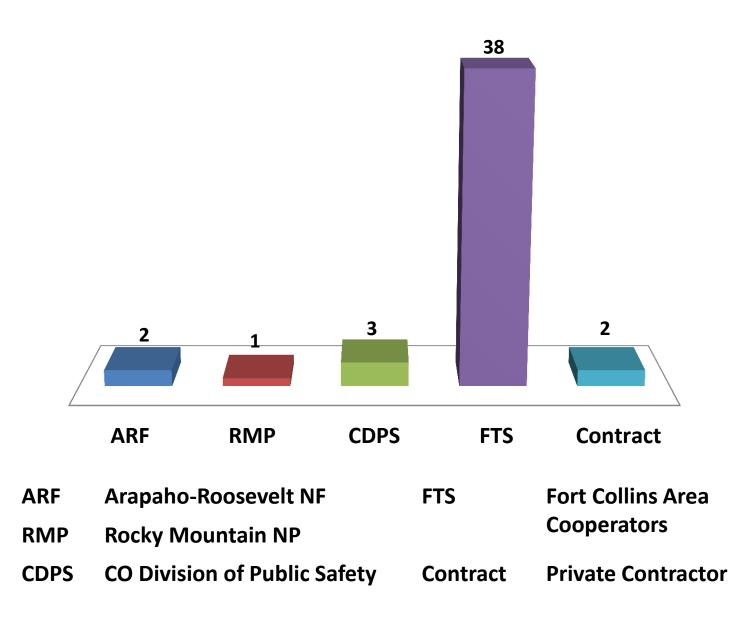
Engine / WT Requests in Zone by Agency



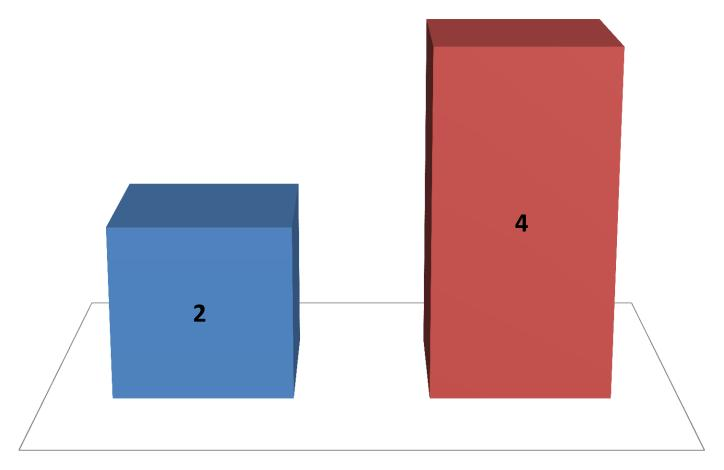
Arapaho Roosevelt NF

Larimer County

Engine / WT Requests Out of Zone by Agency

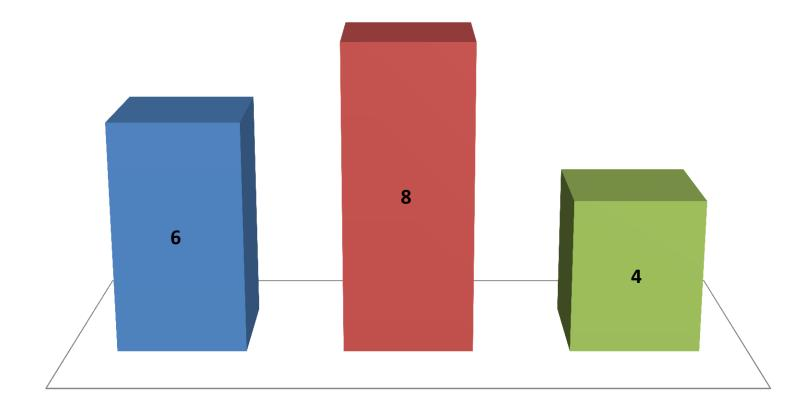


Crew Use in Zone by Agency



LRX

Crew Requests Out of Zone by Agency

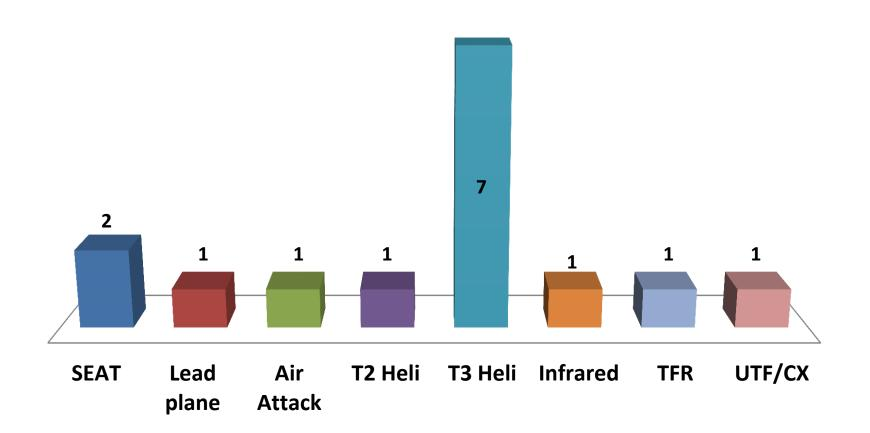


Roosevelt IHC

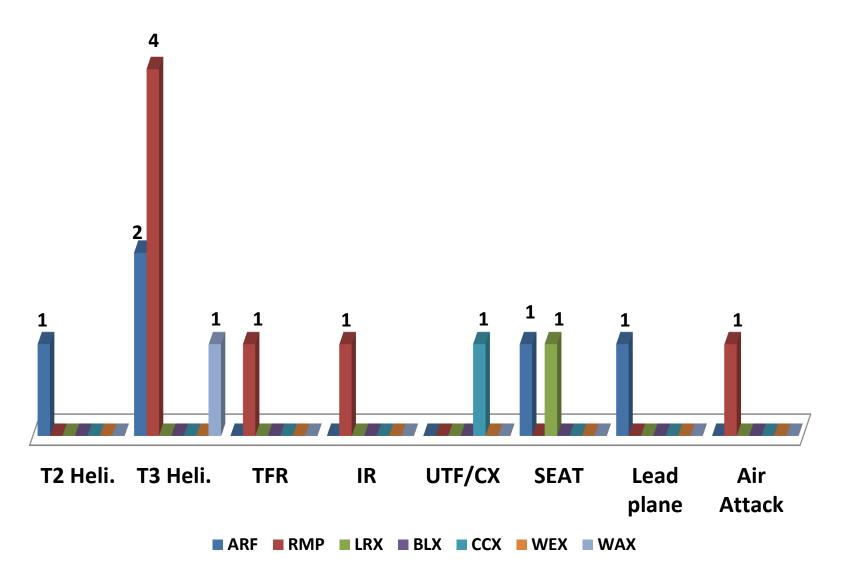
Alpine IHC

Northern CO T2IA

Aircraft in Zone 2015

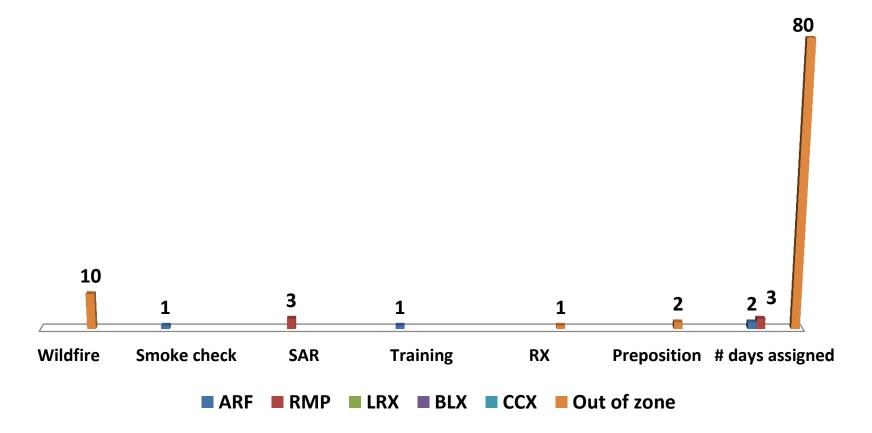


Aircraft Requests in Zone by Agency



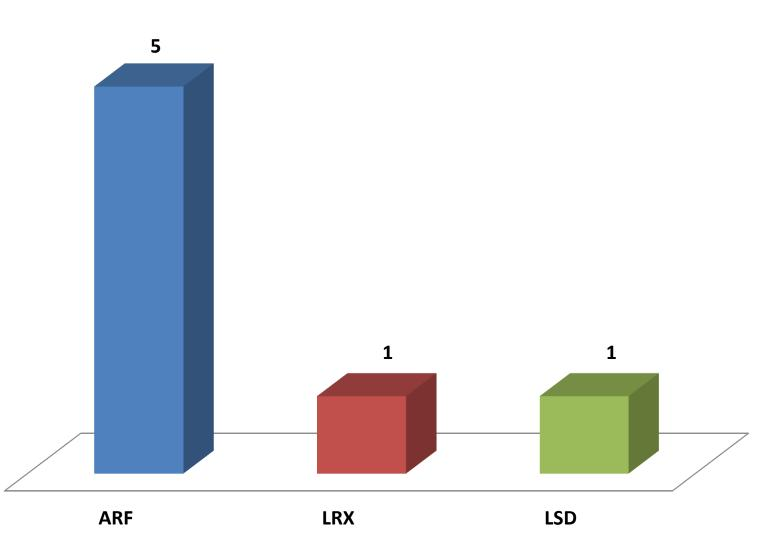
Helicopter N718MD Use

18 TOTAL INCIDENTS 85 DAYS ASSIGNED



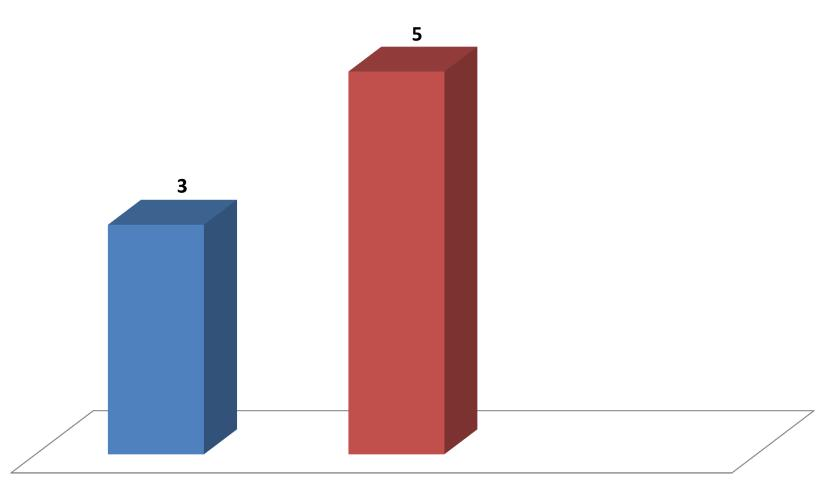
2015 FNL SEAT Base Totals

Number of sorties (7) for 4,235 gallons of retardant



2015 Jeffco Air Tanker Base Totals

Number of sorties (8) for 13,037 gallons of retardant



Large AT